





MONTHLY CLIMATE ASSESSMENT AND OUTLOOK

LA NIÑA ALERT

Issued: 06 March 2025

This condition increases the likelihood of

having above-normal rainfall which could

lead to potential adverse impacts such as

heavy rainfall, floods, flash floods, and rain-

induced landslides over highly vulnerable

OVERVIEW

La Niña conditions remain present in the tropical Pacific and are expected to persist through the February-March-April 2025 season. This condition increases the likelihood of having above-normal rainfall conditions, which could lead to potential adverse impacts such as heavy rainfall, floods, flash floods, and rain-induced landslides over highly vulnerable areas. Most climate models suggest a transition to the El Niño Southern Oscillation (ENSO) neutral phase during the March-April-May 2025 season.

Assessment in February 2025

WEATHER SYSTEMS THAT AFFECTED THE COUNTRY



NORTHEAST MONSOON (AMIHAN) Cold and drier winds from the northeast bring rains over the eastern side of the country

the	
the	
v	

F

EASTERLIES Warm winds blowing from the east may bring cloudiness

east may bring cloudiness over the eastern part of the country

SHEAR LINE

Zone of converging winds associated with the extension of a frontal system that often brings thunderstorms and rainshowers

LOCALIZED THUNDERSTORM

Warm Isolated heavy and dense dark clouds with one or more sudden electric discharges manifested by lightning and thunder often accompanied by showers of rains.



INTERTROPICAL CONVERGENCE ZONE (ITCZ) Series of low pressure areas brought about by converging Northeast (NE) and Southeast (SE) winds that cause thunderstorms and rainshowers

Zone of associated wi frontal system thunderstorms





+20% or -20% from the normal

Central Visayas, most of Northern Mindanao, Davao Region and CARAGA

TEMPERATURE

Mean surface air temperatures observed across the country were near-average to above- average.



Mountainous Luzon 11.5°C – 25.5°C

Lowlands Luzon 16.3°C – 36.2°C Metro Manila 21.4°C – 33.9°C

Visayas 21.0°C – 34.5°C Mountainous Mindanao 16.9°C – 33.0°C

Lowlands Mindanao 21.5°C – 35.1°C

For further information, please contact the Climatology and Agrometeorology Division (CAD) at Tel No. (02) 8284-0800 local 4920 and 4921



areas.

🌇 PAYONG PAGASA

CLIMPS-10 rev.0/15-08-2023

MONTHLY CLIMATE ASSESSMENT AND OUTLOOK LA NIÑA ALERT

Issued: 06 March 2025

Outlook in March 2025

PAGASA

EXPECTED WEATHER SYSTEMS



NORTHEAST MONSOON (AMIHAN) Cold and drier winds from the northeast bring rains over the eastern side of the country

SHEAR LINE Zone

of converging winds associated with the extension of a frontal system that often brings thunderstorms and rainshowers

Areas

EASTERLIES

pressure

Warm winds blowing from the east may bring cloudiness over the eastern part of the country

about

LOCALIZED THUNDERSTORM

INTERTROPICAL CONVERGENCE ZONE (ITCZ)

Series of low pressure areas brought

and Southeast (SE) winds that cause

thunderstorms and rainshowers

by converging Northeast (NE)

Warm Isolated heavy and dense dark clouds with one or more sudden electric discharges manifested by lightning and thunder often accompanied by showers of rains.

RIDGE OF HIGH PRESSURE AREA (HPA) An extension of a high pressure area characterized by a very light wind and clear skies



PASSAGE OF 0 or 1 TROPICAL CYCLONE OR BAGYO "Bagyo"; may refer to tropical depression, tropical storm, severe tropical storm,

lowest

characterized by cloudiness and

rainshowers; areas where a tropical

Ε

LOW PRESSURE AREA (LPA)

of

cyclone can form

typhoon, or super typhoon.

RAINFALL CONDITION

ABOVE NORMAL 120% to 160% than normal most parts of the

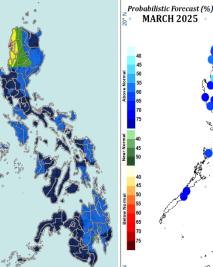
country

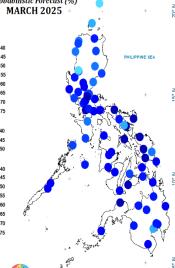


Central Luzon, CALABARZON, Central Visayas, and Western Mindanao



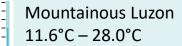






TEMPERATURE

Generally, near-average to above-average surface air temperatures are expected in most parts of the country during the month, except in some parts of MIMAROPA, where slightly below-average temperatures are expected.



Lowlands Luzon 18.6°C – 37.5°C Metro Manila 20.0°C - 36.0°C

> Visayas 21.0°C – 35.7°C

Mountainous Mindanao 14.3°C – 34.0°C

120° E

125° E

Lowlands Mindanao 21.0°C - 36.0°C

PAGASA

For further information, please contact the Climatology and Agrometeorology Division (CAD) at Tel No. (02) 8284-0800 local 4920 and 4921