





# MONTHLY CLIMATE ASSESSMENT AND OUTLOOK

LA NIÑA ALERT

Issued: 09 December 2024

### **OVERVIEW**

La Niña-like conditions are currently prevailing in the tropical Pacific, despite sea surface temperature anomalies (SSTAs) in the monitored Niño region remains within the cool ENSO-neutral range.



La Niña-like condition increases the likelihood of having above-normal rainfall conditions, which could lead to potential adverse impacts such as heavy rainfall, floods, flash floods, and rain-induced landslides over highly vulnerable areas.

### Assessment in November 2024

### WEATHER SYSTEMS THAT AFFECTED THE COUNTRY



#### NORTHEAST MONSOON (AMIHAN)

Cold and drier winds from the northeast bring rains over the eastern side of the country



#### **EASTERLIES**

Warm winds blowing from the east may bring cloudiness over the eastern part of the country



### LOCALIZED THUNDERSTORM

Warm Isolated heavy and dense dark clouds with one or more sudden electric discharges manifested by lightning and thunder often accompanied by showers of rains.



#### LOW PRESSURE AREA (LPA)

Areas of lowest pressure characterized by cloudiness and rainshowers; areas where a tropical cyclone can form



### INTERTROPICAL CONVERGENCE ZONE (ITCZ)

Series of low pressure areas brought about by converging Northeast (NE) and Southeast (SE) winds that cause thunderstorms and rainshowers



#### SHEAR LINE

Zone of converging winds associated with the extension of a frontal system that often brings thunderstorms and rainshowers PASSAGE OF FOUR (4) TROPICAL CYCLONES Typhoon (TY) Marce (international name: Yixing), Typhoon (TY) Nika (Toraji), Super Typhoon (STY) Ofel (Usagi), and Super Typhoon (STY) Pepito (Man-yi)

### RAINFALL CONDITION



Northern Luzon and parts of Central Luzon



ABOVE NORMAL

120% greater than the normal

Bicol Region and most of Mindanao

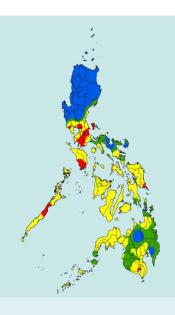


SOCCSKSARGEN and the Zamboanga Peninsula



BELOW NORMAL
20%-60% reduction from the normal

rest of the country



# **TEMPERATURE**

Surface air temperatures in November were generally warmer-than-average in most parts of the country.

---

Mountainous Luzon 15.6°C to 28.2°C

Lowlands Luzon 21.0°C to 29.5°C



Metro Manila 22.5°C to 34.0°C

Visayas 23.5°C to 31.8°C



Mountainous Mindanao 18.4°C to 33.8°C

Lowlands Mindanao 22.1°C to 33.9°C







# MONTHLY CLIMATE ASSESSMENT AND OUTLOOK LA NIÑA ALERT

Issued: 09 December 2024

### Outlook in December 2024

### **EXPECTED WEATHER SYSTEMS**



### NORTHEAST MONSOON (AMIHAN)

Cold and drier winds from the northeast bring rains over the eastern side of the country



#### LOCALIZED THUNDERSTORM

Warm Isolated heavy and dense dark clouds with one or more discharges sudden electric manifested by lightning and thunder often accompanied by showers of



SHEAR LINE

lowest characterized by cloudiness and rainshowers: areas where a tropical cyclone can form

### PASSAGE OF 1-2 TROPICAL CYCLONES OR **BAGYO**

"Bagyo"; may refer to tropical depression, tropical storm, severe tropical storm, typhoon, or super typhoon.



### **EASTERLIES**

Warm winds blowing from the east may bring cloudiness over the eastern part of the




### RIDGE OF HIGH PRESSURE AREA (HPA)

An extension of a high pressure area characterized by a very light wind and clear skies



#### Zone converging associated with the extension of a frontal system that often brings thunderstorms and rainshowers

# **RAINFALL CONDITION**



most parts of the country

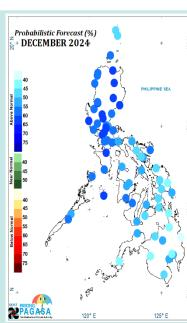


# AROVE NORMAL

120% greater than the normal

**Probabilistic** forecasts further suggest a high likelihood of nearto above-normal rainfall conditions in most regions





### **TEMPERATURE**

In terms of temperature, near-average to warmer-than-average surface air temperatures are generally expected in most parts of the country.

Mountainous Luzon 11.8°C to 26.8°C

**Lowlands Luzon** 17.4°C to 37.6°C Metro Manila 14.0°C to 33.7°C

Visayas 21.3°C to 35.0°C Mountainous Mindanao 14.0°C to 33.7°C

**Lowlands Mindanao** 19.4°C to 36.2°C