

Republic of the Philippines DEPARTMENT OF SCIENCE AND TECHNOLOGY Philippine Atmospheric, Geophysical and Astronomical Services Administration (PAGASA) Weather Division



# **TROPICAL CYCLONE BULLETIN NR. 2**

# Tropical Depression ROMINA

Issued at 2:00 PM, 22 December 2024 Valid for broadcast until the next bulletin at 5:00 PM today.

## "ROMINA" MAINTAINS ITS STRENGTH WHILE MOVING NORTHWARD TOWARDS THE SOUTHERN KALAYAAN ISLANDS

## Location of Center (1:00 PM)

The center of Tropical Depression ROMINA was estimated based on all available data at 285 km South of Kalayaan, Palawan (Pag-asa Island) (OUTSIDE PAR) (8.5°N, 114.7°E).

#### Intensity

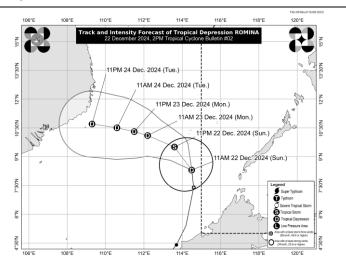
Maximum sustained winds of 55 km/h near the center, gustiness of up to 70 km/h, and central pressure of 1004 hPa

**Present Movement** 

Northward at 35 km/h

**Extent of Tropical Cyclone Winds** 

Strong winds extend outwards up to 200 km from the center



TRACK AND INTENSITY FORECAST									
Date and Time	Center Position			Intensity		Movement			
	Lat. (°N)	Lon. (°E)	Location	MSW (km/h)	Cat.	dir. and speed (km/h)			
<b>12-Hour Forecast</b> 11:00 PM 22 December 2024	9.5	113.6	190 km South Southwestof Kalayaan, Palawan (Pag-asa Island) (OUTSIDE PAR)	65	TS	NW 15			
24-Hour Forecast 11:00 AM 23 December 2024	10.1	112.2	250 km West Southwest of Kalayaan, Palawan (Kagitingan Reef) (OUTSIDE PAR)	55	TD	WNW 15			
<b>36-Hour Forecast</b> 11:00 PM 23 December 2024	10.3	111.5	315 km West Southwest of Kalayaan, Palawan (Pag-asa Island) (OUTSIDE PAR)	55	TD	WNW Slowly			
<b>48-Hour Forecast</b> 11:00 AM 24 December 2024	10.5	110.6	410 km West of Kalayaan, Palawan (Pag-asa Island) (OUTSIDE PAR)	55	TD	WNW 10			
60-Hour Forecast 11:00 PM 24 December 2024	10.7	109.3	545 km West of Kalayaan, Palawan (Pag-asa Island) (OUTSIDE PAR)	45	TD	W 10			

TROPICAL CYCLONE WIND SIGNALS (TCWS) IN EFFECT									
TCWS No.	Luzon	Visayas	Mindanao						
1	Kalayaan Islands	-	-						
Wind threat: Strong winds	Warning lead time: <b>36 hours</b> Range of wind speeds: <b>39 to 61 km/h (Beaufort 6 to 7)</b> Potential impacts of winds: <b>Minimal to minor threat to life and property</b>								



"tracking the sky...helping the country."

Weather and Flood Forecasting Center Senator Miriam P. Defensor-Santiago Avenue Brgy. Central, Quezon City 1100, Philippines Page 1 of 3



Republic of the Philippines DEPARTMENT OF SCIENCE AND TECHNOLOGY Philippine Atmospheric, Geophysical and Astronomical Services Administration (PAGASA) Weather Division



# **TROPICAL CYCLONE BULLETIN NR. 2**

Tropical Depression ROMINA

Issued at 2:00 PM, 22 December 2024 Valid for broadcast until the next bulletin at 5:00 PM today.

## OTHER HAZARDS AFFECTING LAND AREAS

## Heavy Rainfall Outlook

Refer to Weather Advisory No. 26 issued at 2:00 PM today for the heavy rainfall outlook due to Shear Line and Tropical Cyclone ROMINA

#### Severe Winds

The wind signals warn the public of the general wind threat over an area due to the tropical cyclone. Local winds may be slightly stronger/enhanced in coastal and upland/mountainous areas exposed to winds. Winds are less strong in areas sheltered from the prevailing wind direction.

• Minimal to minor impacts from strong winds are possible within any of the areas under Wind Signal No. 1.

The highest Wind Signal which may be hoisted during the occurrence of ROMINA is Wind Signal No. 2.

#### HAZARDS AFFECTING COASTAL WATERS

#### 24-Hour Sea Condition Outlook

Up to very rough seas over the following coastal waters:

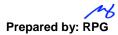
Up to 4.5 m: The seaboards of Batanes, Babuyan Islands, llocos Norte, and Kalayaan Islands
Sea travel is risky for all types or tonnage of vessels. All mariners must remain in port or, if underway, seek shelter or safe harbor as soon as possible until winds and waves subside.

#### Up to rough seas over the following coastal waters:

- Up to 4.0 m: The northern and eastern seaboards of Polillo Islands and Catanduanes; the seaboards of Camarines Norte; the northern seaboard of Camarines Sur.
- Up to 3.5 m: The seaboards of mainland Cagayan, Isabela, Aurora, and northern mainland Quezon; the eastern seaboards of Albay and Sorsogon; the northern and eastern seaboards of Northern Samar; the remaining seaboard of Ilocos Region.
- Up to 3.0 m: The western seaboard of Lubang Islands; the eastern seaboard of Eastern Samar
- Mariners of small seacrafts, including all types of motorbancas, are advised not to venture out to sea under these conditions, especially if inexperienced or operating ill-equipped vessels.

#### Up to moderate seas over the following coastal waters:

- Up to 2.5 m: The eastern seaboards of Camarines Sur, Dinagat Islands, and Surigao del Sur; the remaining seaboard of Catanduanes; the western seaboards of Zambales, Bataan, Batangas, Occidental Mindoro, and mainland Palawan; the seaboards of Calamian and Cuyo Islands.
- Up to 2.0 m: The eastern seaboards of Davao Oriental and Davao Occidental; the eastern seaboard of mainland Quezon.
- Mariners of motorbancas and similarly-sized vessels are advised to take precautionary measures while venturing out to sea and, if possible, avoid navigation under these conditions.



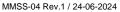
Page 2 of 3

"tracking the sky...helping the country."

Weather and Flood Forecasting Center Senator Miriam P. Defensor-Santiago Avenue Brgy. Central, Quezon City 1100, Philippines



Republic of the Philippines DEPARTMENT OF SCIENCE AND TECHNOLOGY Philippine Atmospheric, Geophysical and Astronomical Services Administration (PAGASA) Weather Division





# **TROPICAL CYCLONE BULLETIN NR. 2**

Tropical Depression ROMINA

Issued at 2:00 PM, 22 December 2024 Valid for broadcast until the next bulletin at 5:00 PM today.

#### TRACK AND INTENSITY OUTLOOK

- Although currently moving northward, ROMINA is forecast to turn northwestward today before turning generally west northwestward for the remainder of the forecast period. On the forecast track, ROMINA may pass near the southern portion of the Kalayaan Islands area in the next 24 hours. It must be noted that a brief entry within the Philippine Area of Responsibility is not ruled out.
- ROMINA may briefly reach tropical storm category within the next 12 hours before weakening into a tropical depression for the rest of the forecast period.
- It must be emphasized that the track may still shift within the limit of the forecast confidence cone as the tropical cyclone continues to further organize.

Considering these developments, the public and disaster risk reduction and management offices concerned are advised to take all necessary measures to protect life and property. Persons living in areas identified to be highly or very highly susceptible to these hazards are advised to follow evacuation and other instructions from local officials. For heavy rainfall warnings, thunderstorm/rainfall advisories, and other severe weather information specific to your area, please monitor products issued by your local PAGASA Regional Services Division.

The next tropical cyclone bulletin will be issued at 5:00 PM today.

DOST-PAGASA



"tracking the sky...helping the country."

Weather and Flood Forecasting Center Senator Miriam P. Defensor-Santiago Avenue Brgy. Central, Quezon City 1100, Philippines



Tel. No.: (+632) 8284-0800 ext. 4800 Website: https://bagong.pagasa.dost.gov.ph